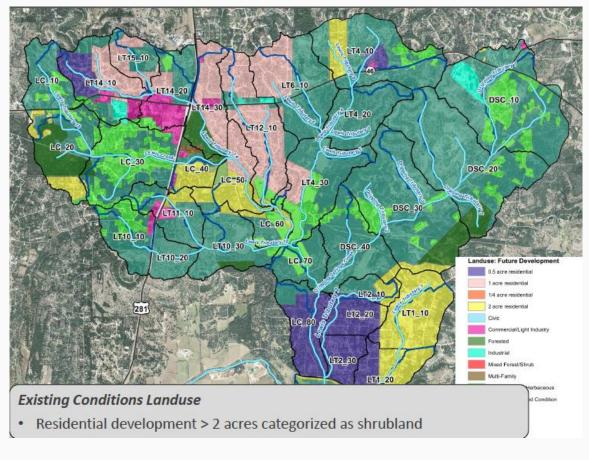
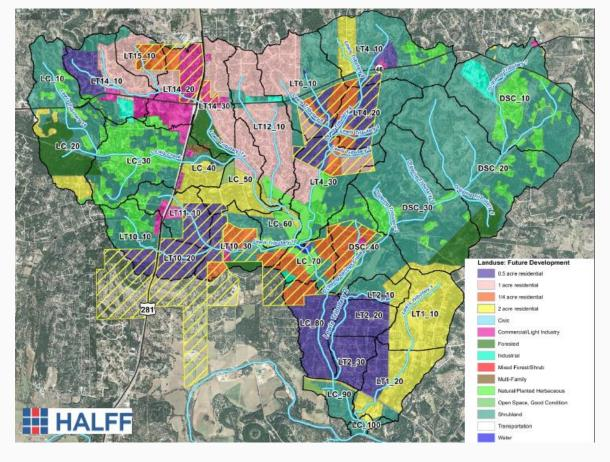
4S Ranch, Bulverde and ETJ

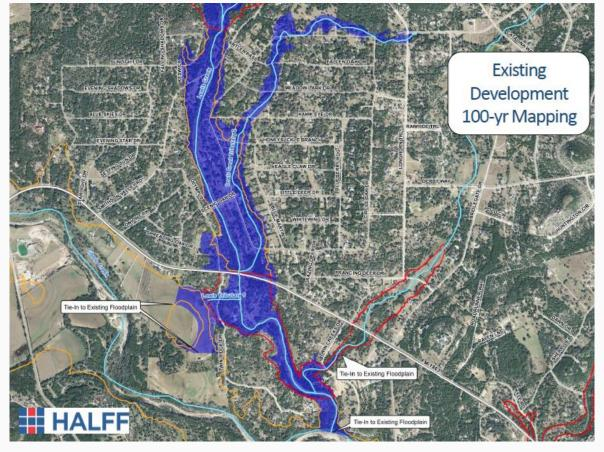
Water Quality Permit amendment



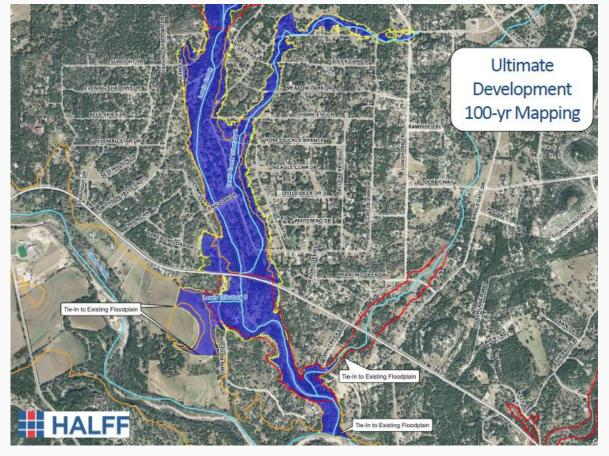
Source: "Existing Conditions Landuse." Lewis Creek Drainage Study. N.p., n.d. Web. 10 Nov. 2015. http://bulverdetx.gov/245/Lewis-Creek-Drainage-Study.



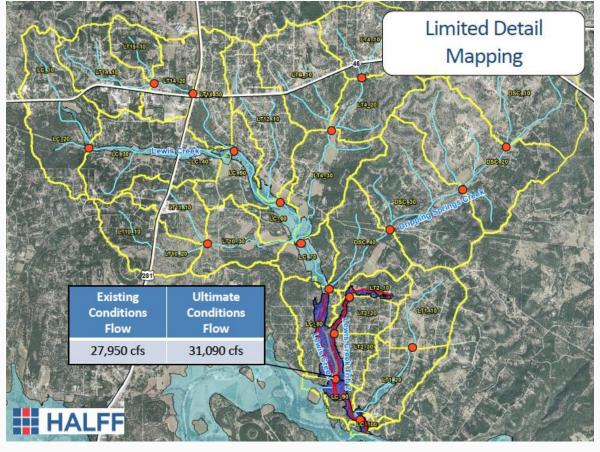
Source: "5-10 Year Develpment Projection Landuse." Lewis Creek Drainage Study. N.p., n.d. Web. 10 Nov. 2015. https://bulverdetx.gov/245/Lewis-Creek-Drainage-Study.



Source: "Existing Developent 100-year Mapping." Lewis Creek Drainage Study. N.p., n.d. Web. 10 Nov. 2015. http://bulverdetx.gov/245/Lewis-Creek-Drainage-Study>.

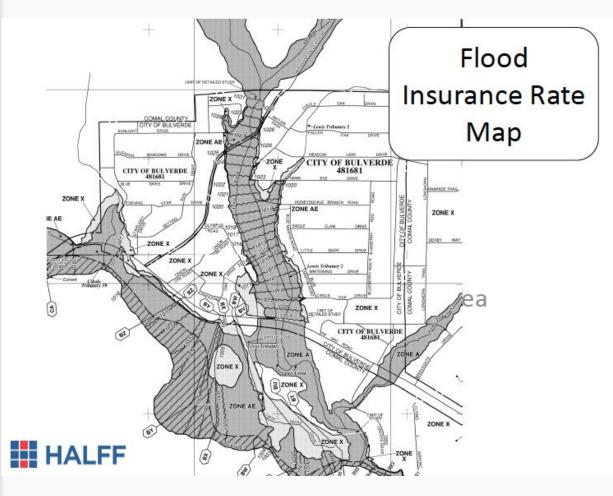


Source: "Ultimate Development 100-year MApping." Lewis Creek Drainage Study. N.p., n.d. Web. 10 Nov. 2015. http://bulverdetx.gov/245/Lewis-Creek-Drainage-Study.



Source: "Existing Conditions Landuse." Lewis Creek Drainage Study. N.p., n.d. Web. 10 Nov. 2015. http://bulverdetx.gov/245/Lewis-Creek-Drainage-Study.

Residents whose homes are not currently in the floodplain are getting flooded.



Source: "Flood Insurance Rate Map." Lewis Creek Drainage Study. N.p., n.d. Web. 10 Nov. 2015. http://bulverdetx.gov/245/Lewis-Creek-Drainage-Study.

1996 Floodplain

Flood Advisory Committee Comal County Map

2006 Floodplain Dedicated to the scientific study of caves and karst.

Affiliated with the Texas Memorial Museum, The University of Texas at Austin, the National Speleological Society, and the Texas Speleological Association.

> President: George Veni, Ph.D., 11304 Candle Park, San Antonio, TX 78249, 210-558-4403, gveni@flash.net Editor: Jim Kennedy, 3406 Catalina Dr., Austin, TX 78741-7041, 512-327-9721, jkennedy@batcon.org

Secretary: Logan McNatt, 4419 Clawson, Austin, TX 78745, 512-462-9581, loganmc@freewwweb.comloganmc@freewwweb.com Treasurer: Orion Knox, 3302 Beverly, Austin, TX 78703, 512-453-4070, janorion-knox@worldnet.att.net

SALES INVOICE

22 October 2005

Chance Sparks, CFM Director of Planning and Development

City of Bulverde 30360 Cougar Bend Bulverde, TX 78163

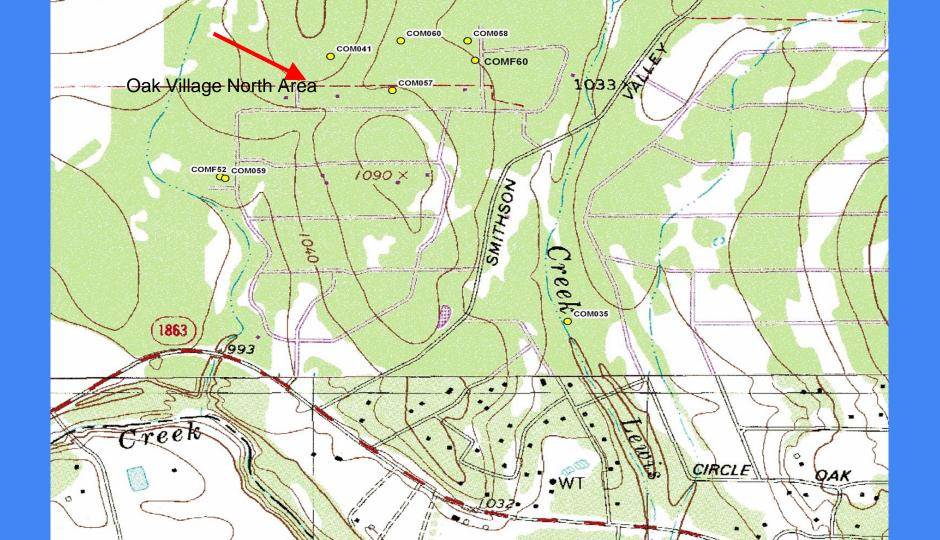
For:

To:

Data search fee, Oak Village North, Comal County, Texas; 1 hr x \$25/hr \$25.00

Total due \$25.00

Make check payable to "Texas Speleological Survey" and send to Orion Knox at address above. Thank you for supporting the TSS.

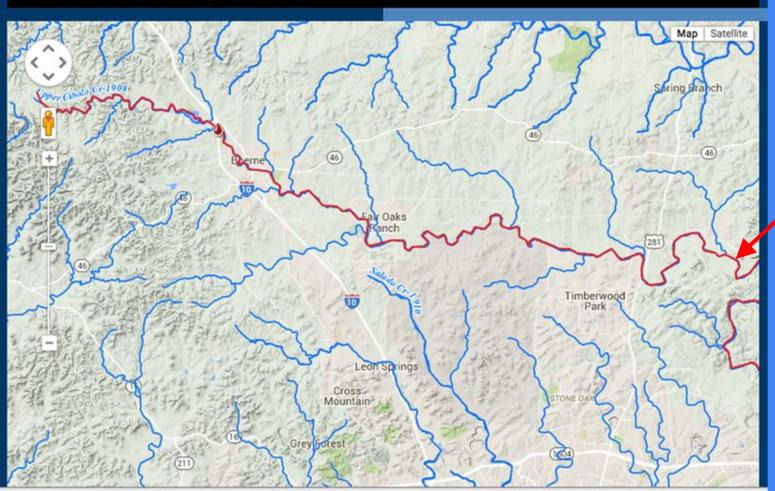


Name	Stream Segment	Daily Average Flow	Cubic Feet per Second	
45 Ranch WWTP	1908, Lewis Creek	480,000	0.74281	
Bulverde 46 Water Recycling Center	1908, Upper Cibolo	60,000	0.09283	
C D Reed WWTP	1908, Upper Cibolo	180,000	0.2785	
Cibolo Valley WWTP	1908, Upper Cibolo Creek	500,000	0.7736	
CISD Smithson Valley High School	1908, Dripping Springs Creek	27,000	0.04178	
Johnson Ranch WWTP	1908, Upper Cibolo Creek	75,000	0.116	
Park Village WWTP	1908, Upper Cibolo Creek	195,000	0.3017	
Spring Branch Middle School	1908, Upper Cibolo Creek	13,000	0.02011	

			ro Tyroo	TCEQ ID Number			Stream Segment	Limit -Daily AVERAGE flow in
WWTP	6000 FT N OF INTERX OF SMITHSON VALLEY RD & FM 1863	COMAL	WASTEWATE R	WQ001509500	PERMIT	ACTIVE	1908, Lewis Creek	480,000
BULVERDE 46 WATER RECYCLING		COMAL	WASTEWATE R	WQ001413100	PERMIT	ACTIVE	1908, Upper Cibolo	60,000
WWTP	1015 E AMMANN RD BULVERDE TX 78163 2019	COMAL	WASTEWATE R	WQ001509200	PERMIT	ACTIVE	1908, Upper Cibolo	180,000
	1600 SE OF 281 AND 1863	COMAL	WASTEWATE R	WQ001498800	PERMIT	ACTIVE	1908, Upper Cibolo Creek	500,000
SMITHSON VALLEY HIGH	14001 HIGHWAY 46 W SPRING BRANCH TX 78070 7053	COMAL	WASTEWATE R	WQ001429500 1	PERMIT	ACTIVE	1908, Dripping Springs Creek	27,000
RANCH	3695 FM 1863 BULVERDE TX 78163	COMAL	WASTEWATE R	WQ001497500	PERMIT	ACTIVE	1908, Upper Cibolo Creek	75,000
VILLAGE WWTP	APPROXIMATEL Y 5,900 FT DUE SOUTH OF THE INTERSECTION	COMAL	WASTEWATE R		PERMIT	ACTIVE		

Ultimate Flow Condition Reported in the Halff Study for the City of Bulverde

- ❖ Total: 854.13 gallons per minute
- **♦** 13,954,204.478448 US gpm
 - > 31,090 cubic ft per sec.
- ❖ 13,954,204.478448 US gpm to acre feet to 74,057 acre feet



Under the Influence of Surface Water and so what is permitted to flow into streams IS interacting with your drinking water.

https://www.tceq.texas.gov/drinkingwater/swmor/swmor/index_monitoring.html

Edwards Aquifer Authority 210- 222-2204

Trinity Glen Rose Ground Water Conservation District 210 - 698-1155

TCEQ Region 13- 210-490-3096 TCEQ Corporate office 512- 239-1000

Water Pollution Abatement Plans and Contributing Zone Plans

Are submitted in Phases.

Contain Geologic Assessments outlining sensitive features.

Can run con currently with or come AFTER a TPDES permit (for a Waste water treatment discharge permit)

TPDES permits do not require approval or input from the Edwards Aquifer TCEQ staff

For informed decision making, cities should require these plans to be in place and approved before accepting

Contributing Zone plans do not require that higher level of review as Water Pollution Abatement Plans - no Geologic Assessment involved

http://www.tceq.state.tx.us/assets/public/permitting/waterquality/forms/00582.pdf

No consideration for Cumulative Impact in TCEQ permitting process.

Streams are receiving:

gravity fed sewer lines and the consequent sewage spills

waste water treatment plant effluent that creates wetlands comprised of water not treated to drinking water, or contact recreation standards

stormwater runoff that carries lawn pesticides, fertilizers, oil spills, Polycyclic Aromatic Hydrocarbons,

while permits are never denied and dealt as if there is infinite capacity for this sensitive area to deal with pollutant discharge.

Improving Standards

Negotiated settlements have produced more protections that are piecemeal and NOT subsequently applied to sensitive areas outside of agreed upon projects.

No calculations or caps on cumulative impacts on a region.

Beneficial reuse - purple pipe adaptation to resource

No consideration given to interaction of permitting of Waste water discharge and public supply wells

sampling point needed along Cibolo Creek directly after the confluence of Lewis and Dripping Springs Creeks Questions pg. 1 Has a soil analysis been completed and submitted as part of the WQ application? Did the Wastewater section include the Edwards Aguifer Region 13 staff in analyzing this WQ permit? If not, why not? Does the section issuing the permit know the answers to the following questions? If not, why are they not considered relevant to making a technical decision surrounding water quality in this sensitive area?

Did 4S claim this on their Contributing Zone Application? "Permanent BMPs or measures are not required to prevent pollution of surface water or groundwater that originates on-site or flows off the site, including pollution caused by contaminated stormwater runoff, and an explanation is attached"

where are the Drainage paths and patterns to neighboring properties?

where are the Drainage Paths and patterns from the site to surface streams?

Will Guadalupe Blanco River Authority be the operator of the WWTP? What is the Impervious Cover on this phase of the project?

Questions (2)

Has this administrative requirement been met?

Submit one (1) original and one (1) copy of the application, plus additional copies as needed for each affected incorporated city, groundwater conservation district, and county in which the project will be located. The TCEQ will distribute the additional copies to these jurisdictions.

http://www.tceq.state.tx.us/assets/public/compliance/field_ops/eapp/F-10257_contributing_zone_plan_application.pdf

What are the measures for minimizing surface stream contamination as asked for in Attachment P , in the Contributing Zone Application?

"Measures for Minimizing Surface Stream Contamination. A description of the measures that will be used to avoid or minimize surface stream contamination and changes in the way in which water enters a stream as a result of the construction and development is attached. The measures address increased stream flashing, the creation of stronger flows and in-stream velocities, and other in-stream effects caused by the regulated activity, which increase erosion that result in water quality degradation."

What are the BMPs for On Site Stormwater?
What are the BMPs for surface Streams?
Where is the stormwater generated by the project being diverted to?

Questions (3)

What sampling data has been used to establish limitations for BOD, and nutrients?

Lewis Creek is ephemeral with pockets of wetlands, being that it flows to the Cibolo (on the recharge zone) why is TCEQ not asking for a Denitrification plant, Ultraviolet disinfection?

Why are the standards 5 5 and .5?

Has any staff been out to the site?

If so whom and when?

Are you aware the developers map in the public notice shows an outdated version of the flood plain?

Questions (4)

Tier 1-

https://www.tceq.texas.gov/permitting/401certification/401certification_definition.htm

Where is this application and it's attachment?

Since it pertains to 4S is this information on file at the library?

Did any staff go out to the site to verify Best Management Practices are used as stated?

Has it been handed over to the City of Bulverde? the Groundwater Conservation district? the USACE district engineer?

Tier 2- review for 401 Certification Dredge Fill

did the following authorities receive notice?

according to TAC 279?

https://texreg.sos.state.tx.us/public/readtac\$ext.TacPage?sl=R&app=9&p_dir=&p_rloc=&p_tloc=&p_ploc=&p_dir=&p_rloc=&p_dir=&p_rloc=&p_dir=&p_rloc=&p_dir=&p_rloc=&p_dir=&p_rloc=&p_dir=&p_rloc=&p_dir=&p_rloc=&p_dir=&p_rloc=&p_dir=&p_rloc=&p_dir=&p_rloc=&p_dir=&p_rloc=&p_dir=&p_rloc=&p_dir=&p_rloc=&p_dir=&p_rloc=&p_dir=&p_dir=&p_rloc=&p_dir=

Questions (5)

- 1) the adjacent landowners;
- (2) the mayor and health authorities of the city or town in which the activity is or will be located or in which waste is or will be disposed;
- (3) the county judge and health authorities of the county in which the facility is located or in which waste is or will be disposed;
- (4) the Texas Parks and Wildlife Department;
- (5) the United States Department of Interior Fish and Wildlife Service;
- (6) the Texas Water Development Board;
- (7) the United States Commerce Department, National Marine Fisheries Service;
- (8) the EPA, Region 6;
- (9) the Texas General Land Office;
- (10) the Secretary of the Coastal Coordination Council; and
- (11) the applicant.
- (c) Any public notice issued under subsection (b) of this section shall contain:
- (1) the applicant's name and mailing address, together with the name and mailing address of the party conducting the activity, if different from the applicant;
- (2) a brief written description of the activity;
- (3) a statement that the applicant is seeking certification under the federal CWA, §401;
- (4) a statement that any comments concerning the application may be submitted to the executive director of the agency, Attention 401
- Coordinator, MC 150, P.O. Box 13087, Austin, Texas 78711-3087, and a deadline for written public comment of no less than 30 days;
- (5) a statement that a copy of the application is available for review in the office of the federal licensing or permitting agency's office; and
- (6) a statement indicating how persons can request a public meeting.
- (d) The executive director may waive notice requirements of this section when it is determined that a certification will be waived.
- (e) The executive director may waive notice and meeting requirements of this section and §§279.6 279.8 of this title (relating to Public Comments, Public Meetings, and Notice of Public Meeting) and issue a final agency action in accordance with §§279.10 279.12 of this title (relating to Final Agency Action on National Pollutant Discharge Elimination System (NPDES) Permits; Final Agency Action on Department of the Army Permits; and Other State Certification) when an emergency as defined in §279.3 of this title (relating to Definitions) has been determined to exist and it is in the public interest to issue a certification decision in less than 30 days.